Ongoing research at HungaroMet

Gabriella Szépszó

szepszo.g@met.hu

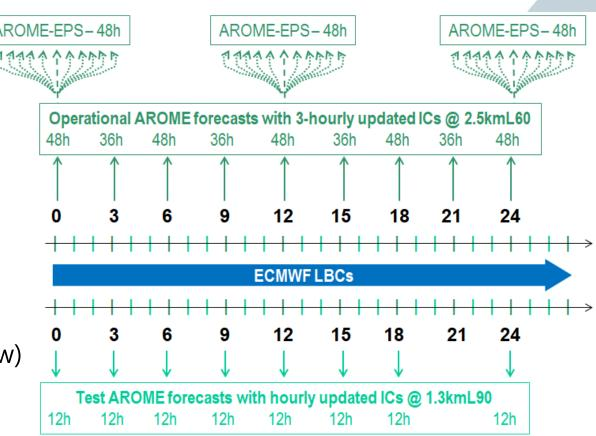
Directorate for Climate, Research and Development

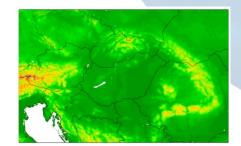




Numerical weather prediction developments

- Short-range weather forecasts based on the AROME NWP model under the umbrella of ACCORD and LACE consortia
- Assimilation of surface, radiosonde, aircraft, GPS and satellite measurements
- Ongoing research and developments:
 - resolution upgrade: 2.5kmL60 → 1.3kmL90
 - hourly assimilation cycle
 - additional measurements (soil moisture, snow)
 - representative ensemble predictions
- 15-60 minute outputs for forecasters and applications (hydrology, renewable energy)
- Post-processing of raw model outputs







Developments supplying climate research

- Revision and extension of observation network in Hungary
- Digitalization of archive time series
- Investigation of climate change in Hungary using measurements and model projections
- Continuous development of the data and the methods: homogenization, interpolation, convection-permitting climate modelling, urban modelling

Improvement of the existing public databases: odp.met.hu, klimadat.met.hu (next slide),
 nater.mbfsz.gov.hu

Contaged

Service and the serv

- Dedicated climate portal with the following content:
 - Observations and projections (digital atlas)
 - Sectoral information
 - Automatic and tailored climate services
 - Scientific and other information on climate change







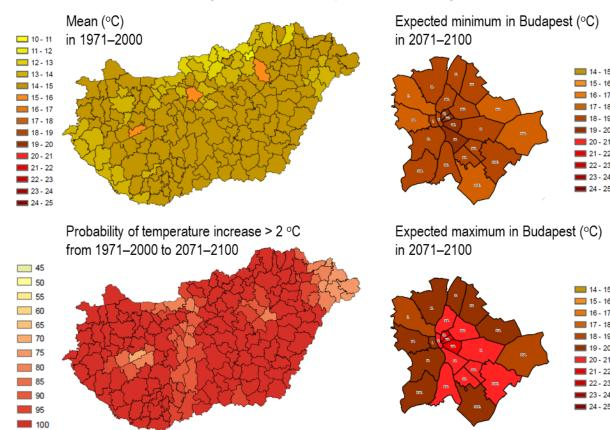




- Maps, graphs and data of temperature and precipitation indicators for climate impact studies, strategy making, media, private interests
- Detailed information on changes in Hungary: good quality observations + simulations
- Publicly available interface (in Hungarian):
 klimadat.met.hu
- Period: 1971–2100
- 1 and 10 km resolution
- Projection uncertainties in form of probability maps, quantile maps
- Continuous update and extension

Model	Resolution	Scenario	Area
ALADIN	10 km	RCP4.5, RCP8.5	Hungary
REMO	10 km	RCP4.5, RCP8.5	Hungary
SURFEX	1 km	RCP4.5, RCP8.5	Budapest

Daily minimum temperature in July



Integrated climate policy support system

 Submitted project proposal for harmonised data availability in the Danube Region for climate vulnerability assessment by strengthening the cooperation of key actors and by developing integrated and uniform data-based solutions



- Data background development: gridded climate database from measurements and RCM results, climate indicators
- 2. Development of a **uniform vulnerability assessment framework**: inventory of climate risks, risk map, methodology, pilot vulnerability assessments
- 3. Strategic and **policy integration** facilitation, **awareness raising**: Danube Region Adaptation Policy Support Platform, user guide, e-learnings, publications, collection of good practices, national roadmaps, stakeholder workshops
- Interreg framework, project evaluation is expected in Q3/2024



Thank you for your attention!

e-mail: szepszo.g@met.hu